

COVID-19 Data Update

Week ending April 23, 2022

All data are provisional.

3,822 new COVID-19 cases were recorded for the week ending April 23, 2022. This is a 46% increase compared to the previous week (2,619 cases). These data do not include at-home tests. This is the sixth consecutive week where COVID-19 cases increased compared to the previous week.

The weekly COVID-19 positivity rate was 17.6%, up from 14.6% the previous week.

Overall COVID-19 diagnostic tests totaled 21,704, an increase from the previous week's total of 17,882 tests.

7-day case rate per 100,000 persons was 401, up from 275 for the previous week.

Buffalo city COVID-19 cases comprised ~32.7% of new COVID-19 cases this past week (Buffalo city population is 29.2% of all Erie County residents).

24 ZIP codes had a 7-day case rate over 400 per 100,000 persons. The ZIP code 14221 had the highest number of reported COVID-19 cases, at 229 reported cases. As in previous weeks, the highest 7-day case rates are primarily located in the suburban ZIP codes.

Erie County COVID-19 Hospitalization Data: See Figures 4a and 4b. NYSDOH publishes updated hospitalization data by region at https://coronavirus.health.ny.gov/daily-hospitalization-summary.

Erie County COVID-19 Vaccination Data: See Section 2. NYSDOH updates vaccine data daily. Demographic data: https://coronavirus.health.ny.gov/demographic-vaccination-data.

Erie County COVID-19 Mortality Data: Mortality data are updated through April 12, 2022 based on data available to ECDOH. Updated totals will be available in a future report. NYSDOH reports COVID-19 mortality data at https://coronavirus.health.ny.gov/fatalities-0. See Section 3.

<u>CONTENTS</u>	
Section 1: COVID-19 Case Data	
Figure 1: Confirmed COVID-19 Cases by Age Group & Gender (to date)	Page 1
Figure 2: Confirmed COVID-19 Cases by Age Group and Gender (latest week)	Page 1
Table 1: New COVID-19 Cases in the Past Seven Days	Page 1
Table 2: Confirmed COVID-19 Cases by ZIP Code	Page 2
Figure 3: Erie County Weekly k-12 Student and School Staff Cases	Page 4
Figures 4a and 4b: Erie County COVID-19 Hospitalizations	Page 5
Section 2: COVID-19 Vaccination Data	
Table 3: Erie County COVID-19 Vaccination Rates by Age and ZIP Code	Page 6
Section 3: COVID-19 Mortality Data	
Tables 4 & 5: Erie County COVID-19 Deaths By Age Group	Page 8
Table 6: Erie County COVID-19 Deaths by Residence	Page 8

Section 1: Confirmed COVID-19 Cases

Figure 1

Confirmed COVID-19 Cases by Age Group and Gender (March 2020-present)

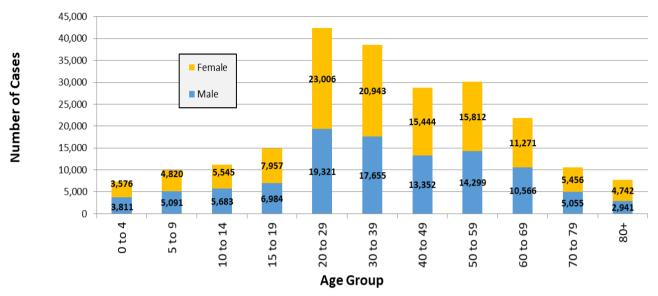


Figure 2 Confirmed COVID-19 Cases by Age Group (April 17-23, 2022)

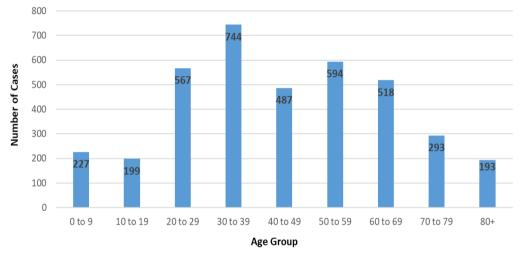


Table 1

New Cases in Past Seven Days, Past Six Weeks

Week Ending	New Cases in Past 7 Days	Total New Cases in the Past Seven Days per 100,000 Persons*	This metric shows trends over time. *Population Source: 2020 U.S. Census Bureau
3/19/2022	501	52.5	
3/26/2022	675	70.7	
4/2/2022	996	104.4	
4/9/2022	1,632	171.0	
4/16/2022	2,619	274.5	
4/23/2022	3,822	400.5	

Table 2

Confirmed COVID-19 Cases by ZIP Code

14221 Amherst/Williamsville/Clarend 229 53,555 61.1 14224 West Seneca 216 39,889 77.4 14150 Tonawanda 213 41,676 73.0 14075 Hamburg 201 41,937 68.5 14086 Lancaster 167 31,847 77.9 14225 Cheektowaga 133 23,426 81.1 14127 Orchard Park 129 29,961 61.5 14226 Amherst (Snyder/Eggertsville) 126 29,267 61.5 14227 Cheektowaga 117 22,665 73.7 14226 Amherst (Snyder/Eggertsville) 126 29,267 61.5 14223 Tonawanda 117 22,665 73.7 14217 Kenmore 110 23,480 66.9 14043 Depew 106 24,742 61.2 14206 Buffalo (Kaisertown) 94 20,751 64.7 14072 Grand Island	ZIP Code	City	Cases	Zip Code Population**	New Daily Cases per 100,000 Persons on 7-Day Rolling Average ¹	Total New Cases per 100,000 Persons in the Past 7 Days ²
14150 Tonawanda 213 41,676 73.0 14075 Hamburg 201 41,937 68.5 14086 Lancaster 167 31,847 74.9 14225 Cheektowaga 165 33,385 70.6 14215 Buffalo (East) 145 39,999 51.8 14227 Cheektowaga 133 23,426 81.1 14127 Orchard Park 129 29,961 61.5 14226 Amherst (Snyder/Eggertsville) 126 29,267 61.5 14223 Tonawanda 117 22,665 73.7 14217 Kenmore 110 23,480 66.9 14024 Depew 106 24,742 61.2 14205 Buffalo (Kaisertown) 94 20,751 64.7 14072 Grand Island 91 20,374 63.8 14216 Buffalo (North) 86 22,431 54.8 14228 Amherst (Getzville) 85 <t< td=""><td>14221</td><td>Amherst/Williamsville/Clarenc</td><td>229</td><td>53,555</td><td>61.1</td><td>427.6</td></t<>	14221	Amherst/Williamsville/Clarenc	229	53,555	61.1	427.6
14075 Hamburg 201 41,937 68.5 14086 Lancaster 167 31,847 74.9 14225 Cheektowaga 165 33,385 70.6 14215 Buffalo (East) 145 39,999 51.8 14227 Cheektowaga 133 23,426 81.1 14127 Orchard Park 129 29,961 61.5 14226 Amherst (Snyder/Eggertsville) 126 29,267 61.5 14227 Kenmore 110 23,480 66.9 14217 Kenmore 110 23,480 66.9 14043 Depew 106 24,742 61.2 14220 Buffalo (South) 104 24,227 61.3 14206 Buffalo (Kaisertown) 94 20,751 64.7 14072 Grand Island 91 20,374 63.8 14216 Buffalo (North) 86 22,431 54.8 14222 Aurora 77 17,329<	14224	West Seneca	216	39,889	77.4	541.5
14086 Lancaster 167 31,847 74.9 14225 Cheektowaga 165 33,385 70.6 14215 Buffalo (East) 145 39,999 51.8 14227 Cheektowaga 133 23,426 81.1 14127 Orchard Park 129 29,961 61.5 14226 Amherst (Snyder/Eggertsville) 126 29,267 61.5 14223 Tonawanda 117 22,665 73.7 14217 Kenmore 110 23,480 66.9 14043 Depew 106 24,742 61.2 14206 Buffalo (South) 104 24,227 61.3 14206 Buffalo (Kaisertown) 94 20,751 64.7 14072 Grand Island 91 20,374 63.8 14216 Buffalo (North) 86 22,431 54.8 14228 Amherst (Getzville) 85 20,857 58.2 14207 Buffalo (University)	14150	Tonawanda	213	41,676	73.0	511.1
14225Cheektowaga16533,38570.614215Buffalo (East)14539,99951.814227Cheektowaga13323,42681.114127Orchard Park12929,96161.514226Amherst (Snyder/Eggertsville)12629,26761.514223Tonawanda11722,66573.714217Kenmore11023,48066.914043Depew10624,74261.214220Buffalo (South)10424,22761.314206Buffalo (Kaisertown)9420,75164.714072Grand Island9120,37463.814216Buffalo (North)8622,43154.814228Amherst (Getzville)8520,85758.214052Aurora7717,32963.514214Buffalo (University)7519,77554.214207Buffalo (Black Rock/Riverside)7024,46540.914051Amherst (East)6919,53350.514211Buffalo (South)4714,69445.714210Buffalo (South)4714,69445.714210Buffalo (Broadway)/Sloan4110,64155.014021Buffalo (Downtown)4011,54949.514022Buffalo (Downtown)4011,54949.514210Buffalo (Downtown)4011,54949.514212Buffalo (Downtown	14075	Hamburg	201	41,937	68.5	479.3
14215Buffalo (East)14539,99951.814227Cheektowaga13323,42681.114127Orchard Park12929,96161.514226Amherst (Snyder/Eggertsville)12629,26761.514223Tonawanda11722,66573.714217Kenmore11023,48066.914043Depew10624,74261.214220Buffalo (South)10424,22761.314206Buffalo (Kaisertown)9420,75164.714072Grand Island9120,37463.814216Buffalo (North)8622,43154.814228Amherst (Getzville)8520,85758.214052Aurora7717,32963.514214Buffalo (University)7519,77554.214207Buffalo (Black Rock/Riverside)7223,55243.714218Lackawanna7119,03953.314213Buffalo (West Side)7024,46540.914051Amherst (East)6919,53350.514211Buffalo (South)4714,69445.714212Buffalo (Broadway)/Sloan4110,64155.014004Alden4012,70445.014004Alden409,39260.814210Buffalo (Downtown)4011,54949.514224Buffalo (Cowntown)4011,5	14086	Lancaster	167	31,847	74.9	524.4
14227Cheektowaga13323,42681.114127Orchard Park12929,96161.514226Amherst (Snyder/Eggertsville)12629,26761.514223Tonawanda11722,66573.714217Kenmore11023,48066.914043Depew10624,74261.214220Buffalo (South)10424,22761.314206Buffalo (Kaisertown)9420,75164.714072Grand Island9120,37463.814216Buffalo (North)8622,43154.814228Amherst (Getzville)8520,85758.214052Aurora7717,32963.514214Buffalo (University)7519,77554.214207Buffalo (Black Rock/Riverside)7223,55243.714218Lackawanna7119,03953.314213Buffalo (West Side)7024,46540.914051Amherst (East)6919,53350.514211Buffalo (South)4714,69445.714212Buffalo (Broadway)/Sloan4110,64155.014004Alden4012,70445.014004Alden409,39260.814204Buffalo (Downtown)4011,54949.514224Buffalo (East)398,69164.114057Eden368,11663.4 </td <td>14225</td> <td>Cheektowaga</td> <td>165</td> <td>33,385</td> <td>70.6</td> <td>494.2</td>	14225	Cheektowaga	165	33,385	70.6	494.2
14127Orchard Park12929,96161.514226Amherst (Snyder/Eggertsville)12629,26761.514223Tonawanda11722,66573.714217Kenmore11023,48066.914043Depew10624,74261.214220Buffalo (South)10424,22761.314206Buffalo (Kaisertown)9420,75164.714072Grand Island9120,37463.814216Buffalo (North)8622,43154.814228Amherst (Getzville)8520,85758.214052Aurora7717,32963.514214Buffalo (University)7519,77554.214207Buffalo (Black Rock/Riverside)7223,55243.714218Lackawanna7119,03953.314213Buffalo (West Side)7024,46540.914051Amherst (East)6919,53350.514214Buffalo (South)4714,69445.714218Lackawanna7119,03953.314213Buffalo (Keettowaga6522,61141.114219Blasdell6011,53674.314059Elma498,93378.414210Buffalo (South)4714,69445.714212Buffalo (South)4714,69445.714213Buffalo (Cowth)4012,704	14215	Buffalo (East)	145	39,999	51.8	362.5
14226Amherst (Snyder/Eggertsville)12629,26761.514223Tonawanda11722,66573.714217Kenmore11023,48066.914043Depew10624,74261.214220Buffalo (South)10424,22761.314206Buffalo (Kaisertown)9420,75164.714072Grand Island9120,37463.814216Buffalo (North)8622,43154.814228Amherst (Getzville)8520,85758.214052Aurora7717,32963.514214Buffalo (University)7519,77554.214207Buffalo (Black Rock/Riverside)7223,55243.714218Lackawanna7119,03953.314213Buffalo (West Side)7024,46540.914051Amherst (East)6919,53350.514211Buffalo (South)4714,69445.714212Buffalo (South)4714,69445.714212Buffalo (South)4714,69445.714212Buffalo (South)4714,69445.714212Buffalo (South)4714,69445.714212Buffalo (Couth)4714,69445.714212Buffalo (Couth)4714,69445.714212Buffalo (Couth)4714,69445.714214Buffalo (Couth)47 </td <td>14227</td> <td>Cheektowaga</td> <td>133</td> <td>23,426</td> <td>81.1</td> <td>567.7</td>	14227	Cheektowaga	133	23,426	81.1	567.7
14223Tonawanda11722,66573.714217Kenmore11023,48066.914043Depew10624,74261.214220Buffalo (South)10424,22761.314206Buffalo (Kaisertown)9420,75164.714072Grand Island9120,37463.814216Buffalo (North)8622,43154.814228Amherst (Getzville)8520,85758.214052Aurora7717,32963.514214Buffalo (University)7519,77554.214207Buffalo (Black Rock/Riverside)7223,55243.714218Lackawanna7119,03953.314213Buffalo (West Side)7024,46540.914051Amherst (East)6919,53350.514211Buffalo/Cheektowaga6522,61141.114219Blasdell6011,53674.314059Elma498,93378.414210Buffalo (South)4714,69445.714212Buffalo (Beroadway)/Sloan4110,64155.014004Alden4012,70445.014021Buffalo (Downtown)4011,54949.514222Buffalo (Contown)4014,04640.714204Buffalo (Elmwood Village)4014,04640.714204Buffalo (Elmwood Village)40 <t< td=""><td>14127</td><td>Orchard Park</td><td>129</td><td>29,961</td><td>61.5</td><td>430.6</td></t<>	14127	Orchard Park	129	29,961	61.5	430.6
14217Kenmore11023,48066.914043Depew10624,74261.214220Buffalo (South)10424,22761.314206Buffalo (Kaisertown)9420,75164.714072Grand Island9120,37463.814216Buffalo (North)8622,43154.814228Amherst (Getzville)8520,85758.214052Aurora7717,32963.514214Buffalo (University)7519,77554.214207Buffalo (Black Rock/Riverside)7223,55243.714218Lackawanna7119,03953.314213Buffalo (West Side)7024,46540.914051Amherst (East)6919,53350.514211Buffalo/Cheektowaga6522,61141.114219Blasdell6011,53674.314059Elma498,93378.414210Buffalo (South)4714,69445.714212Buffalo (Broadway)/Sloan4110,64155.014004Alden4012,70445.014021Buffalo (Downtown)4011,54949.514222Buffalo (Elmwood Village)4014,04640.714204Buffalo (East)398,69164.114057Eden368,11663.4	14226	Amherst (Snyder/Eggertsville)	126	29,267	61.5	430.5
14043Depew10624,74261.214200Buffalo (South)10424,22761.314206Buffalo (Kaisertown)9420,75164.714072Grand Island9120,37463.814216Buffalo (North)8622,43154.814228Amherst (Getzville)8520,85758.214052Aurora7717,32963.514214Buffalo (University)7519,77554.214207Buffalo (Black Rock/Riverside)7223,55243.714218Lackawanna7119,03953.314213Buffalo (West Side)7024,46540.914051Amherst (East)6919,53350.514211Buffalo/Cheektowaga6522,61141.114219Blasdell6011,53674.314059Elma498,93378.414210Buffalo (South)4714,69445.714212Buffalo (South)4714,69445.714212Buffalo (Broadway)/Sloan4110,64155.014004Alden4012,70445.014021Buffalo (Downtown)4011,54949.514222Buffalo (Elmwood Village)4014,04640.714204Buffalo (Elmwood Village)4014,04640.714205Eden368,11663.4	14223	Tonawanda	117	22,665	73.7	516.2
14220Buffalo (South)10424,22761.314206Buffalo (Kaisertown)9420,75164.714072Grand Island9120,37463.814216Buffalo (North)8622,43154.814228Amherst (Getzville)8520,85758.214052Aurora7717,32963.514214Buffalo (University)7519,77554.214207Buffalo (Black Rock/Riverside)7223,55243.714218Lackawanna7119,03953.314213Buffalo (West Side)7024,46540.914051Amherst (East)6919,53350.514211Buffalo/Cheektowaga6522,61141.114219Blasdell6011,53674.314059Elma498,93378.414210Buffalo (Broadway)/Sloan4110,64155.014004Alden4012,70445.014031Clarence409,39260.814201Buffalo (Downtown)4011,54949.514222Buffalo (Elmwood Village)4014,04640.714204Buffalo (East)398,69164.114057Eden368,11663.4	14217	Kenmore	110	23,480	66.9	468.5
14220Buffalo (South)10424,22761.314206Buffalo (Kaisertown)9420,75164.714072Grand Island9120,37463.814216Buffalo (North)8622,43154.814228Amherst (Getzville)8520,85758.214052Aurora7717,32963.514214Buffalo (University)7519,77554.214207Buffalo (Black Rock/Riverside)7223,55243.714218Lackawanna7119,03953.314213Buffalo (West Side)7024,46540.914051Amherst (East)6919,53350.514211Buffalo/Cheektowaga6522,61141.114219Blasdell6011,53674.314059Elma498,93378.414210Buffalo (Broadway)/Sloan4110,64155.014004Alden4012,70445.014031Clarence409,39260.814201Buffalo (Downtown)4011,54949.514222Buffalo (Elmwood Village)4014,04640.714204Buffalo (East)398,69164.114057Eden368,11663.4	14043	Depew	106	24,742	61.2	428.4
14206Buffalo (Kaisertown)9420,75164.714072Grand Island9120,37463.814216Buffalo (North)8622,43154.814228Amherst (Getzville)8520,85758.214052Aurora7717,32963.514214Buffalo (University)7519,77554.214207Buffalo (Black Rock/Riverside)7223,55243.714218Lackawanna7119,03953.314213Buffalo (West Side)7024,46540.914051Amherst (East)6919,53350.514211Buffalo/Cheektowaga6522,61141.114219Blasdell6011,53674.314059Elma498,93378.414210Buffalo (Broadway)/Sloan4110,64155.014004Alden4012,70445.014031Clarence409,39260.814202Buffalo (Downtown)4011,54949.514224Buffalo (Elmwood Village)4014,04640.714204Buffalo (East)398,69164.114057Eden368,11663.4	14220		104		61.3	429.3
14072Grand Island9120,37463.814216Buffalo (North)8622,43154.814228Amherst (Getzville)8520,85758.214052Aurora7717,32963.514214Buffalo (University)7519,77554.214207Buffalo (Black Rock/Riverside)7223,55243.714218Lackawanna7119,03953.314213Buffalo (West Side)7024,46540.914051Amherst (East)6919,53350.514211Buffalo/Cheektowaga6522,61141.114219Blasdell6011,53674.314059Elma498,93378.414210Buffalo (South)4714,69445.714212Buffalo (Broadway)/Sloan4110,64155.014004Alden4012,70445.014031Clarence409,39260.814201Buffalo (Downtown)4011,54949.514222Buffalo (Elmwood Village)4014,04640.714204Buffalo (East)398,69164.114057Eden368,11663.4	14206	· · · · ·	94			453.0
14216Buffalo (North)8622,43154.814228Amherst (Getzville)8520,85758.214052Aurora7717,32963.514214Buffalo (University)7519,77554.214207Buffalo (Black Rock/Riverside)7223,55243.714218Lackawanna7119,03953.314213Buffalo (West Side)7024,46540.914051Amherst (East)6919,53350.514211Buffalo/Cheektowaga6522,61141.114219Blasdell6011,53674.314059Elma498,93378.414210Buffalo (South)4714,69445.714212Buffalo (Broadway)/Sloan4110,64155.014004Alden4012,70445.014021Buffalo (Downtown)4011,54949.514222Buffalo (Courtown)4011,54949.514224Buffalo (East)398,69164.114057Eden368,11663.4	14072		91		63.8	446.6
14228Amherst (Getzville)8520,85758.214052Aurora7717,32963.514214Buffalo (University)7519,77554.214207Buffalo (Black Rock/Riverside)7223,55243.714218Lackawanna7119,03953.314213Buffalo (West Side)7024,46540.914051Amherst (East)6919,53350.514211Buffalo/Cheektowaga6522,61141.114219Blasdell6011,53674.314059Elma498,93378.414210Buffalo (South)4714,69445.714212Buffalo (Broadway)/Sloan4110,64155.014004Alden4012,70445.014031Clarence409,39260.814202Buffalo (Downtown)4011,54949.514204Buffalo (Elmwood Village)4014,04640.714204Buffalo (East)398,69164.114057Eden368,11663.4						383.4
14052Aurora7717,32963.514214Buffalo (University)7519,77554.214207Buffalo (Black Rock/Riverside)7223,55243.714218Lackawanna7119,03953.314213Buffalo (West Side)7024,46540.914051Amherst (East)6919,53350.514211Buffalo/Cheektowaga6522,61141.114219Blasdell6011,53674.314059Elma498,93378.414210Buffalo (South)4714,69445.714212Buffalo (Broadway)/Sloan4110,64155.014004Alden4012,70445.014031Clarence409,39260.814201Buffalo (Downtown)4011,54949.514222Buffalo (Elmwood Village)4014,04640.714204Buffalo (East)398,69164.114057Eden368,11663.4						407.5
14214Buffalo (University)7519,77554.214207Buffalo (Black Rock/Riverside)7223,55243.714218Lackawanna7119,03953.314213Buffalo (West Side)7024,46540.914051Amherst (East)6919,53350.514211Buffalo/Cheektowaga6522,61141.114219Blasdell6011,53674.314059Elma498,93378.414210Buffalo (South)4714,69445.714212Buffalo (Broadway)/Sloan4110,64155.014004Alden4012,70445.014031Clarence409,39260.814201Buffalo (Downtown)4011,54949.514204Buffalo (Elmwood Village)4014,04640.714204Buffalo (East)398,69164.114057Eden368,11663.4						444.3
14207Buffalo (Black Rock/Riverside)7223,55243.714218Lackawanna7119,03953.314213Buffalo (West Side)7024,46540.914051Amherst (East)6919,53350.514211Buffalo/Cheektowaga6522,61141.114219Blasdell6011,53674.314059Elma498,93378.414210Buffalo (South)4714,69445.714212Buffalo (Broadway)/Sloan4110,64155.014004Alden4012,70445.014031Clarence409,39260.814201Buffalo (Downtown)4011,54949.514222Buffalo (Elmwood Village)4014,04640.714204Buffalo (East)398,69164.114057Eden368,11663.4		Buffalo (University)				379.3
14218Lackawanna7119,03953.314213Buffalo (West Side)7024,46540.914051Amherst (East)6919,53350.514211Buffalo/Cheektowaga6522,61141.114219Blasdell6011,53674.314059Elma498,93378.414210Buffalo (South)4714,69445.714212Buffalo (Broadway)/Sloan4110,64155.014004Alden4012,70445.014031Clarence409,39260.814201Buffalo (Downtown)4011,54949.514222Buffalo (Elmwood Village)4014,04640.714204Buffalo (East)398,69164.114057Eden368,11663.4			72			305.7
14213Buffalo (West Side)7024,46540.914051Amherst (East)6919,53350.514211Buffalo/Cheektowaga6522,61141.114219Blasdell6011,53674.314059Elma498,93378.414210Buffalo (South)4714,69445.714212Buffalo (Broadway)/Sloan4110,64155.014004Alden4012,70445.014031Clarence409,39260.814201Buffalo (Downtown)4011,54949.514222Buffalo (Elmwood Village)4014,04640.714204Buffalo (East)398,69164.114057Eden368,11663.4						372.9
14051Amherst (East)6919,53350.514211Buffalo/Cheektowaga6522,61141.114219Blasdell6011,53674.314059Elma498,93378.414210Buffalo (South)4714,69445.714212Buffalo (Broadway)/Sloan4110,64155.014004Alden4012,70445.014031Clarence409,39260.814201Buffalo (Downtown)4011,54949.514222Buffalo (Elmwood Village)4014,04640.714204Buffalo (East)398,69164.114057Eden368,11663.4						286.1
14211Buffalo/Cheektowaga6522,61141.114219Blasdell6011,53674.314059Elma498,93378.414210Buffalo (South)4714,69445.714212Buffalo (Broadway)/Sloan4110,64155.014004Alden4012,70445.014031Clarence409,39260.814201Buffalo (Downtown)4011,54949.514222Buffalo (Elmwood Village)4014,04640.714204Buffalo (East)398,69164.114057Eden368,11663.4						353.2
14219Blasdell6011,53674.314059Elma498,93378.414210Buffalo (South)4714,69445.714212Buffalo (Broadway)/Sloan4110,64155.014004Alden4012,70445.014031Clarence409,39260.814201Buffalo (Downtown)4011,54949.514222Buffalo (Elmwood Village)4014,04640.714204Buffalo (East)398,69164.114057Eden368,11663.4				,		287.5
14059Elma498,93378.414210Buffalo (South)4714,69445.714212Buffalo (Broadway)/Sloan4110,64155.014004Alden4012,70445.014031Clarence409,39260.814201Buffalo (Downtown)4011,54949.514222Buffalo (Elmwood Village)4014,04640.714204Buffalo (East)398,69164.114057Eden368,11663.4						520.1
14210Buffalo (South)4714,69445.714212Buffalo (Broadway)/Sloan4110,64155.014004Alden4012,70445.014031Clarence409,39260.814201Buffalo (Downtown)4011,54949.514222Buffalo (Elmwood Village)4014,04640.714204Buffalo (East)398,69164.114057Eden368,11663.4						548.5
14212Buffalo (Broadway)/Sloan4110,64155.014004Alden4012,70445.014031Clarence409,39260.814201Buffalo (Downtown)4011,54949.514222Buffalo (Elmwood Village)4014,04640.714204Buffalo (East)398,69164.114057Eden368,11663.4						319.9
14004Alden4012,70445.014031Clarence409,39260.814201Buffalo (Downtown)4011,54949.514222Buffalo (Elmwood Village)4014,04640.714204Buffalo (East)398,69164.114057Eden368,11663.4						385.3
14031Clarence409,39260.814201Buffalo (Downtown)4011,54949.514222Buffalo (Elmwood Village)4014,04640.714204Buffalo (East)398,69164.114057Eden368,11663.4		· · · · · · · · · · · · · · · · · · ·				314.9
14201Buffalo (Downtown)4011,54949.514222Buffalo (Elmwood Village)4014,04640.714204Buffalo (East)398,69164.114057Eden368,11663.4						425.9
14222Buffalo (Elmwood Village)4014,04640.714204Buffalo (East)398,69164.114057Eden368,11663.4						346.4
14204Buffalo (East)398,69164.114057Eden368,11663.4		, ,		•		284.8
14057 Eden 36 8,116 63.4						448.7
						443.6
	14001	Akron	32	9,464	48.3	338.1
14001 Akton 32 3,404 48.3 14141 Springville 32 7,728 59.2						414.1
14141 Springvine 32 7,728 35.2 14032 Clarence (North) 31 7,989 55.4						388.0
		· · · ·				294.2
14006Angola299,85842.014208Buffalo (east)2911,12537.2						294.2

All data are provisional and represent data available at the time of the report.

Erie County Department of Health Office of Epidemiology

14068 14081	Amherst (Getzville)	28 25	7,150 3,095	55.9 115.4	391.6 807.8
14209	Buffalo (Delaware)	24	7,926	43.3	302.8
14085	Hamburg (Lake View)	15	7,353	29.1	204.0
14047	Derby	14	6,440	х	x
14202	Buffalo (Downtown)	13	3,911	х	х
14025	Boston	11	3,039	х	х
14055	East Concord	10	1,405	х	x
14111	North Collins	10	3,352	х	x
14203	Buffalo	10	1,618	х	х
14080	Holland	9	4,330	х	x
14034	Collins	8	2,742	х	x
14091	Lawtons	7	1,079	х	х
14170	West Falls	6	2,286	х	х
14070	Gowanda	5	6,732	х	x
14139	Wales	5	2,125	х	x
14026	Bowmansville	*	674	х	х
14030	Chaffee	*	1,807	х	х
14033	Colden	*	2,219	х	х
14069	Glenwood	*	844	х	х
14102	Marilla	*	1,281	х	х
14231	Buffalo	*	n/a	х	х
14260-1426	Amherst (UB)	*	10,300	х	х
	All Erie County [†]	3,822	954,236	57.2	400.5

**Population Source: ZIP code data from U.S. Census Bureau, DP-1, General Population & Housing Characteristics

ZCTAs are an approximation of mailing ZIP codes

Buffalo and Erie County from 2010 (U.S. Census Redistricting Data, PL 94-171) Summary File

¹ Calculated by dividing total cases in past 7 days by 7, then dividing by ZIP code pop. & multiplying by 100,000

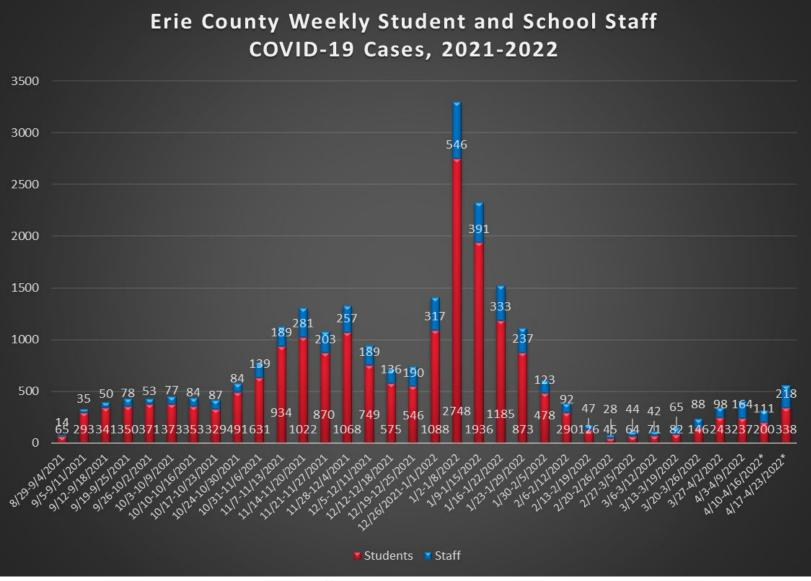
² Calculated by dividing total cases in the past 7 days by the zip code population, and multiplying by 100,000

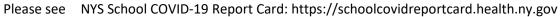
+ Total Population Value for Erie County (954,236) from 2020 U.S. Census Bureau used to calculate 'All Erie County' daily and 7-day case rates Highlighted = 400+ cases per 100,000 residents over seven days

The New York State Department of Health maintains a COVID-19 data dashboard with county-level reporting. <u>https://coronavirus.health.ny.gov/covid-19-data-new-york</u>

All data are provisional and represent data available at the time of the report.

Figure 3: Erie County Weekly k-12 student and school staff COVID-19 cases





*Data are incomplete for the past two weeks due to lags in reporting from schools and labs.

These data may include include self-reported at-home COVID-19 positive tests.

All data are provisional and represent data available at the time of the report.

Erie County Department of Health Office of Epidemiology

Figure 4a

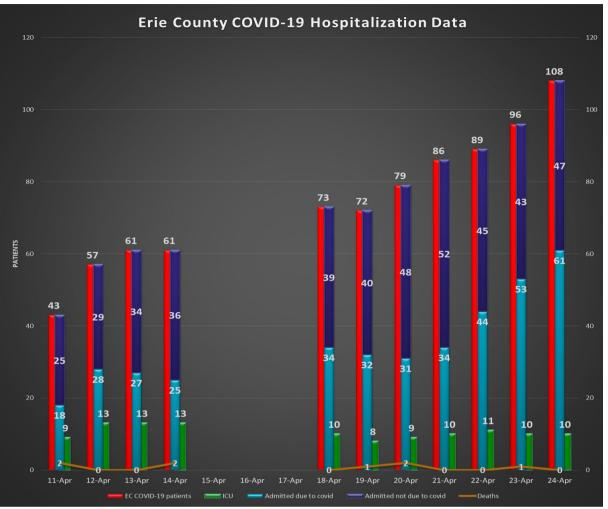
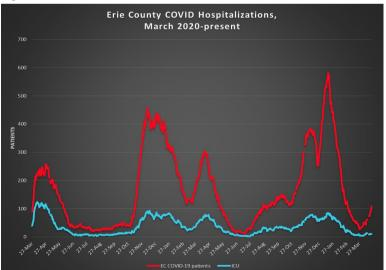


Figure 4b



*Important Note: Due to the holiday, data collection from health care facilities by NYSDOH was paused from 4/15/2022-4/17/2022.

Data provided by Erie County hospitals and NYSDOH. Patients may include residents from outside Erie County. See https://coronavirus.health.ny.gov/daily-hospitalization-summary

Section 2: COVID-19 Vaccine Information

Table 3

Erie County COVID-19 Vaccination Rates, Age & ZIP Code (Data through April 25, 2022)

	Percent of Population Vaccinated (with at least one d								
ZIP Code	City	old	20-34 years old	35-64 years old	65 years old and older	20 years and older			
	North Evans	n/a		n/a	48.3%	41.0%			
	Collins	39.8%	29.3%	35.3%	89.7%	41.6%			
	Farnham	9.8%	21.0%	47.7%	100.0%	43.8%			
	Gowanda	30.0%	30.6%	46.4%	76.2%	48.1%			
	Collins Center	7.8%	100.0%	37.2%	100.0%	50.0%			
	Chaffee	20.0%	52.7%	52.6%	81.6%	59.3%			
	West Falls	30.6%	74.3%	48.7%	100.0%	60.7%			
	North Collins	30.2%	55.5%	61.3%	100.0%	65.9%			
14004		28.4%	53.3%	63.0%	84.4%	66.1%			
	East Concord	29.2%	66.3%	58.9%	100.0%	68.2%			
14025	Boston	34.0%	85.8%	62.8%	69.7%	68.3%			
14080	Holland	29.4%	58.7%	61.5%	96.4%	68.8%			
	Buffalo	36.4%	56.3%	74.2%	85.4%	69.8%			
	Buffalo	37.4%	62.5%	74.5%	79.2%	72.1%			
14208	Buffalo	33.4%	60.5%	85.5%	71.1%	73.2%			
14001	Akron	37.1%	60.1%	66.7%	100.0%	73.2%			
14222	Buffalo (Elmwood Village)	35.9%	60.2%	89.9%	80.6%	74.0%			
14219	Blasdell	35.6%	60.3%	73.4%	97.3%	74.8%			
14047	Derby	36.2%	66.1%	69.5%	100.0%	75.8%			
14091	Lawtons	42.8%	43.8%	86.3%	90.1%	75.9%			
14215	Buffalo	34.2%	63.6%	78.1%	100.0%	76.5%			
14006	Angola	33.6%	67.1%	75.2%	86.3%	76.8%			
14069	Glenwood	35.9%	83.7%	70.0%	88.6%	77.1%			
14204	Buffalo	35.1%	71.8%	75.7%	89.2%	77.2%			
14141	Springville	32.8%	71.6%	70.1%	96.8%	77.3%			
14059	Elma	36.3%	69.4%	73.6%	89.3%	77.6%			
14218	Lackawanna	30.0%	60.9%	79.8%	96.4%	78.0%			
14211	Buffalo	41.3%	71.7%	79.2%	87.4%	78.2%			
14102	Marilla	32.4%	54.6%	83.3%	95.5%	78.5%			
14139	South Wales	34.2%	91.9%	68.5%	100.0%	79.7%			
14207	Buffalo	39.1%	60.8%	93.6%	90.8%	80.0%			
14057	Eden	43.3%	87.9%	70.7%	100.0%	80.4%			
14216	Buffalo	45.6%	68.5%	84.0%	100.0%	80.9%			
14043	Depew	41.1%	69.1%	81.7%	93.3%	81.3%			
	Buffalo	33.1%	72.9%	82.7%	100.0%	82.0%			
	Cheektowaga	42.8%	65.4%	91.2%	92.6%	83.1%			
	Buffalo	41.4%	73.4%	83.7%	98.1%	83.2%			
	East Aurora	59.9%	82.9%	76.3%	100.0%	83.6%			
	Buffalo	41.8%	78.1%	86.3%	93.0%	83.9%			

All data are provisional and represent data available at the time of the report.

https://covid19vaccine.health.ny.gov/vaccine-demographic-data

14150	Tonawanda	43.7%	77.1%	82.6%	94.2%	84.3%
14031	Clarence	49.8%	74.0%	79.3%	100.0%	84.3%
14212	Buffalo	42.1%	81.0%	85.9%	85.3%	84.4%
14217	Kenmore	51.5%	88.0%	79.7%	91.2%	84.5%
14224	West Seneca	47.5%	77.8%	79.8%	100.0%	84.8%
14227	Cheektowaga	52.7%	72.9%	82.6%	100.0%	85.5%
14201	Buffalo	31.2%	84.7%	82.8%	98.8%	85.9%
14169	Wales Center	62.1%	n/a	78.9%	100.0%	86.0%
14213	Buffalo	33.2%	79.9%	89.8%	93.3%	86.1%
14032	Clarence Center	52.0%	100.0%	79.0%	100.0%	86.2%
14202	Buffalo	41.1%	68.8%	100.0%	100.0%	87.0%
14228	Amherst (Getzville)	53.0%	79.4%	90.8%	95.3%	87.2%
14075	Hamburg	50.5%	88.8%	80.7%	100.0%	87.4%
14072	Grand Island	49.8%	91.0%	82.8%	100.0%	88.4%
14051	East Amherst	61.7%	100.0%	82.0%	100.0%	88.8%
14226	Amherst (Snyder/Eggertsville	52.2%	87.0%	87.8%	100.0%	90.1%
14223	Tonawanda	44.5%	85.8%	87.9%	100.0%	90.2%
14127	Orchard Park	56.5%	100.0%	84.1%	100.0%	91.2%
14086	Lancaster	53.7%	92.5%	87.4%	100.0%	91.3%
14026	Bowmansville	100.0%	100.0%	86.8%	100.0%	91.8%
14221	Amherst/Williamsville/Clarer	61.0%	100.0%	88.3%	96.3%	93.0%
14033	Colden	55.4%	100.0%	94.6%	95.9%	95.4%
14085	Lake View	56.9%	88.7%	99.8%	95.8%	96.5%
14068	Getzville	69.8%	100.0%	100.0%	92.8%	97.1%
14134	Sardinia	45.7%	100.0%	100.0%	100.0%	100.0%
14203	Buffalo	62.6%	100.0%	100.0%	100.0%	100.0%
	Total	43.8%	74.6%	81.5%	95.4%	82.8%

Section 3: COVID-19 Mortality Data

Table 4

Erie County COVID-19 Deaths by Age Group (January - December 2021)

Age Group	Jan	Feb	Mar	Apr	May	Jun	Jul	Aug	Sep	Oct	Nov	Dec	Total
<40	3	4	0	4	2	0	1	1	0	3	4	3	25
40 to 49	4	3	1	8	2	0	1	1	1	0	3	7	31
50 to 59	8	11	5	7	5	4	1	6	4	11	12	17	91
60 to 69	31	22	6	24	11	5	1	6	11	15	14	50	196
70 to 79	60	34	16	30	21	4	7	10	15	14	24	46	281
80+	163	62	29	27	24	5	1	17	24	38	40	66	496
Total # of Deaths	269	136	57	100	65	18	12	41	55	81	97	189	1,120
Ave. Death Age	81	76	77	71	74	70	70	74	77	76	73	73	76

Table 5

Erie County COVID-19 Deaths by Age Group (January 1-April 12, 2022)

Age Group	Jan	Feb	Mar	Apr	Total
<40	7	2	0	0	9
40 to 49	9	1	1	0	11
50 to 59	19	9	2	0	30
60 to 69	49	20	3	0	72
70 to 79	57	25	3	0	85
80+	90	40	10	4	144
Total # of Deaths	231	97	19	4	351
Ave. Death Age	74	76	78	86	75

2020 total deaths	1,276
2021 total deaths	1,120
2022 deaths to date	351
Total:	2,747

Table 6

Erie County COVID-19 Deaths by Residence

Residence	Fatalities	% of Fatalities	% of Population*
Buffalo	732	26.6%	29.2%
Erie County Excl. Buffalo	2,015	73.4%	70.8%
All of Erie County	2,747	100.0%	100.0%

*Population Source: Prepared from 2020 Census Bureau

4/26/2022: COVID-19 mortality data will be updated in a future report.